Disaster Management and Landslide Risk Reduction Strategies in The Gebog Sub-District of Kudus Regency, Central Java, Indonesia

Tjahjono Heri^{1*}, Hanafi Fahrudin^{1*}, Trihatmoko Edy², Findayani Aprilia³ and Miftahurridlo Muhammad¹

Department of Geography Universitas Negeri Semarang, 50229, INDONESIA
 Department of Geography Universitas Gadjah Mada Yogjakarta, 55281, INDONESIA

3. Kyoto University, JAPAN

*heriridlo@yahoo.com; fahrudin.hanafi@mail.unnes.ac.id

Abstract

Historically, the Kudus Regency in Central Java Province, Indonesia, has been prone to landslides. This study was conducted in the Gebog Sub-District of Kudus Regency, Central Java, Indonesia. The objectives of this study are: (1) to analyze the level of landslide disaster risk in the Gebog Sub-District, (2) to assess the current community-based landslide risk management activities undertaken by the local population in the Gebog Sub-District and (3) to formulate community-based landslide risk reduction management strategies to mitigate landslide risk. Variables for the level of landslide disaster risk include landslide hazards/threats, vulnerability to landslide hazards and community capacity to deal with landslides. Variables related to the management of landslide risk studied encompass pre-disaster, duringdisaster and post-disaster activities by the community.

Meanwhile, the variables for community-based landslide risk reduction management strategies include threat reduction, vulnerability reduction and enhancing community capacity before, during and after a landslide disaster. The research design is based on field surveys with 99 individuals as research subjects and 33 field units as samples. Data was collected through questionnaires and interviews and analysis was conducted using scoring and ranking. The research findings indicate that the current community-based landslide risk management activities are still low. From the research and focus group discussions, new strategies for community-based landslide risk reduction management were identified to reduce landslide risk.

Keywords: Landslide risk reduction management, Kudus, Central Java.

Introduction

Data from the BPBD of Kudus Regency in 2020³ provided details of landslides in Kambangan Hamlet, Menawan Village with 12 casualties and 7 houses were severely damaged (collapsed). In February 2019, a 12-meter-high cliff with a length of 10 meters fell on the road body, as a result of which the avalanche material as thick as 4 meters

blocked road access, resulting in 115 households being isolated for several days. In addition to this data, on March 1, 2020 at 13.00, there was an avalanche in Rahtawu Village that resulted in 9 houses being severely damaged. The data shows that the increase in landslide incidents is always followed by an increase in losses in the form of both casualties and property.

According to law no. 24 of 2007 on disaster management²³, a disaster is an event or series of events that threaten and disrupt the lives and livelihoods of communities. These events can be caused by natural factors, non-natural factors, or human factors, resulting in environmental damage, property loss and psychological impact.

Landslides are a process of mass movement of soil or rocks in a sloping direction, separating from the stable mass due to the influence of gravity. The movements can be rotational or translational²⁰. Landslides are mass movement involving soil or rocks, or a mixture of both, that move outward or downward on a slope due to destabilization of the composing soil or rocks⁹. There are potential mechanisms for mobilizing and spreading pollutants⁷. Landslides can occur in various locations with differing slopes, requiring significant government expenditure on investigation, design and implementation of mitigation and prevention measures to reduce the likelihood of loss of life and economic damage¹³.

Based on these definitions, landslides in this study are defined as a type of mass movement with either sliding or rotational motion. The moving material may consist of dislodged debris, soil and rocks driven by gravitational forces. They are distinguished from other groups by their movement and lower water content. Different types of landslide threats are influenced by various combinations of environmental and triggering factors⁵.

Disaster risk involves determining and managing three risk components. Efforts to minimize risk are made by (1) reducing the threat, (2) decreasing vulnerability and (3) increasing the capacity of the threatened area. The National Disaster Management Agency (BNPB) has created guidelines for disaster risk mitigation planning as set out in BNPB regulation no. 2 of 2012¹⁹.

The definitions for these terms are as follows: (1) Disaster threat refers to the geological, biological, hydrological,

climatological, geographical, social, cultural, political, economic and technological conditions or characteristics in a specific area over a set period that reduces the ability to prevent, mitigate, prepare for and respond to particular hazards; (2) Vulnerability is a condition within a community that leads to an inability to face disaster threats; (3) Capacity is the ability of an area and its community to take actions that reduce the level of threat and losses from disasters; (4) Risk is the potential for losses due to disasters in a particular area over a specific period which may include death, injuries, illness, threatened lives, loss of a sense of security, displacement, property damage and disruption of community activities¹⁵.

Management of Disaster Risk Reduction: Institutional reinforcement which involves the Government, communities and private sector, is a key factor in disaster risk management. Communities play a significant role in disaster prevention. According to law no. 24 of 2007, disaster prevention is a series of activities aimed at reducing or eliminating disaster risks, either by decreasing the threat or the vulnerability of the affected parties². Communities and Governments need to realize the importance of renewing disaster preparedness and improving their disaster management capabilities⁶. Appropriate measures in risk reduction are urgently needed to save more lives¹¹.

Disaster risk is related to the human capacity to face disasters. Effective disaster management can reduce or minimize risks, thus preventing significant losses due to disasters. Hence, the community's role in managing disaster risks in vulnerable areas must be studied for further risk reduction⁴.

Many studies focus on landslide hazards. However, most existing research primarily examines various factors causing landslides as an effort in landslide hazard mitigation^{12,24}. In landslide research, very few studies concentrate on community-led disaster risk reduction. Considering that communities are the most affected when disasters occur^{1,17}, this study aims to further explore community-led disaster management and risk reduction as a means to minimize losses due to landslides.

Material and Methods

This study was conducted in the Gebog Sub-district, Kudus Regency, Central Java Province. This place was chosen because landslides frequently occur there, particularly in Menawan and Rahtawu villages, triggering material and human loss. The materials used include soil (soil samples) and rocks analyzed in a soil laboratory. The equipment used in this study includes GPS, geological compass, clinometer, Abney level, RBI topographic maps, satellite images, slope maps, geological maps, population density maps, soil maps, plastic for samples, soil knives, analytical scales, a set of tools for soil texture testing and a set for soil consistency testing. The study design is analyzed descriptively and quantitatively, describing field conditions systematically and factually and examining the relationships between the phenomena investigated¹⁶. The population for the study includes both the physical terrain and the human communities residing in disaster-prone areas in the Gebog subdistrict, Kudus Regency. Field samples were taken purposively, based on specific considerations or goals, such as residents living in areas that have previously experienced landslides or are at high risk of landslides. A total of 99 individuals from the community and 33 terrain units were sampled.

The risk variables for landslides consist of three main variables: (a) the threat/hazard of landslides, (b) the vulnerability of the terrain to landslides and (c) the community's capacity to deal with landslides. The threat/hazard value for landslides was obtained by evaluating parameters such as slope inclination, soil texture, rock weathering levels, rock layering structure, landslide cutting/excavation, history, slope slope water management/seepage, vegetation density, rainfall and the distance to objects at risk of landslides. The spatial threat to landslide disasters is presented in a threat/hazard map (Figure 1).

The vulnerability of the terrain to landslides is determined based on social, economic, physical and environmental vulnerabilities. Once calculated, the vulnerability to landslide disasters can be determined using a formula provided by the BNPB¹⁹.

Vulnerability to landslides

- = (0.4 x Value of Social Vulnerability)
- + (0.25 x Value of Economic Vulnerabilty)
- + (0.25 x Value of Physical Vulnerability)
- + (0.1 x Value of Environmental Vulnerability)

The spatial vulnerability to landslide disasters is presented in a vulnerability map (Figure 2).

The community's capacity score is determined using the Hyogo framework for action, comprising five components: (a) disaster management rules and institutions, (b) early warning and disaster risk assessment, (3) disaster education, (4) reduction of basic risk factors and (5) preparedness development across all sectors. The assessment results for community capacity are spatially presented in a map showing community capacity levels for landslide disasters (Figure 3).

Once maps for the threat level, vulnerability level and community capacity level are obtained, a comprehensive risk map for landslide disasters can be created. The risk of landslide disasters is a combination of threat, vulnerability and community capacity, in accordance with the disaster risk formula used by the BNPB (BNPB regulation no. 2 of 2012).

 $R = H \ge V / C$

where R = Disaster Risk; H = Hazard (Threat); V = Vulnerability and C = Community Capacity. Subsequently, the assessment results of landslide disaster risk levels are presented spatially using a landslide disaster risk level map (Figure 4).

The variables for managing landslide disaster risk consist of three main categories, each with several indicators as follows:

- a. Pre-disaster risk management variables include (1) landslide prevention, (2) landslide preparedness, (3) early warning for landslides and (4) landslide mitigation.
- b. During-disaster risk management variables include (1) rescue and evacuation activities including relocation to safer zones, (2) search and rescue (SAR), (3) property preservation, (4) meeting basic needs of refugees, (5) emergency aid, (6) logistical capacity and facilities for aid delivery, (7) communication and information management and (8) survivor response and management.
- c. Post-disaster risk management variables include (1) recovery activities, (2) rehabilitation such as material support for victims and data re-inventory and (3) reconstruction.

For variables related to disaster risk reduction strategy, indicators will be formulated using data on (a) reducing landslide threats, (b) reducing vulnerability to landslides and (c) increasing community capacity against landslides. These are linked to (1) pre-disaster management, (2) management during the disaster and (3) post-disaster management.

Existing data on landslide disaster risk management are analyzed using scoring. In the instrument used to measure these variables, each question offers two answers: "yes" and "no." Respondents selecting "yes" will receive a score of 1 and those selecting "no" will receive a score of 0. The research instrument contains a total of 32 questions to measure landslide risk management. If a respondent answers "yes," they proceed to the next question. These subsequent answers will be used to describe landslide risk management in the research area. The scores are then summed and consulted with a pre-established criteria table to determine the level of landslide risk management in the research area. The detailed steps used for analyzing landslide disaster risk management are as follows:

- 1. Determine the highest score: = $32 \times 1 = 32$
- 2. Determine the lowest score:
- $= 32 \times 0 = 0$
- Calculate the score range:
 = highest score lowest score
 = 32 0 = 32
- 4. Define the criteria to be used: In this study, 5 criteria are used (very low, low, moderate, high, very high).
- Determine the range of criteria which is the score range divided by the number of criteria used.
 = 32/5 = 6.4.

Create a table of criteria classes with score interval classes. The criteria used to determine the level of landslide risk management for each sub-variable can be seen in table 1. The analysis of Community-Based Landslide Disaster Risk Reduction Management Strategy is essentially an extension of existing strategies: This strategy development is analyzed using scoring and ranking or AHP analysis²¹. In the measurement instrument, each statement offers two choices: "agree" and "disagree." A score of 1 is given for "agree," and a score of 0 for "disagree." These scores are then summed up. The total scores from respondents are then ranked. Statements with the most "agree" scores are placed at the beginning of the draft strategy for landslide risk reduction management followed by statements with fewer scores.

These prioritized statements outline activities in the predisaster, during-disaster and post-disaster phases. These activities involve the Government, private sector and community. After the draft strategy was prepared, it was discussed in a Focus Group Discussion (FGD) attended by (a) 13 academic representatives from various fields, (b) the Regional Disaster Management Agency (BPBD, 5 people), (c) the Local Development Planning Agency (BAPPEDA, 3 people), (d) the Social Services Department (2 people), (e) Non-Governmental Organizations (NGOs, 3 people) and (f) Community representatives (3 people).

Criteria for Determining Landslide Disaster Risk Management								
S.N.	Criteria	Interval Class	Frequency (Number of respondents)	Amount in percent (%)				
1	Very low	0 - < 6.4						
2	Low	6.4 - <12.8						
3	Moderate	12.8 - <19.2						
4	High	19.2 - < 25.6						
5	Very high	25.6 - < 32						

Tabla 1

The discussion revised the draft to exclude less relevant activities. It included new ones to be carried out by the community, government and private sector during the predisaster, disaster and post-disaster phases. The outcome is a "Community-Based Landslide Disaster Risk Reduction Management Strategy," as presented in figure 5.

Results

Landslide disaster risk is determined by overlaying three maps: threat map, vulnerability map and community capacity map against landslides. The threat map is derived from scoring physical terrain parameters such as slope angle, soil texture, rock weathering level, rock layering, landslide history, slope excavation, water management, vegetation density, rainfall and distance to at-risk objects. The threat map is shown in figure 1.

The vulnerability map is calculated from the scores of social, economic, physical and environmental vulnerabilities. These values are summed to determine the total vulnerability score which is spatially presented in figure 2. The map of the level of community capacity against landslides is obtained from the scoring and calculation of community capacity indicators with the Framework for Actions (Hyogo Framework for Actions), which consists of five components, namely (1) disaster management rules and institutions, (2) early warning and disaster risk assessment, (3) disaster education, (4) reduction of basic risk factors and (5) development of preparedness at all levels. After the value of community capacity is obtained, it can be spatially presented as a map of the level of community capacity against landslides as in figure 3.

The landslide risk level map is determined based on 3 subvariables, namely the threat sub-variable in the form of a threat map, the vulnerability sub-variable in the form of a vulnerability map and the community capacity subvariable in the form of a map of the level of community capacity towards landslides. After obtaining the landslide threat map, landslide vulnerability map and landslide community capacity map, the three maps are overlaid to determine the landslide risk level map. The distribution and extent of the risk level of landslides in Gebog District, Kudus Regency, are presented in table 2.

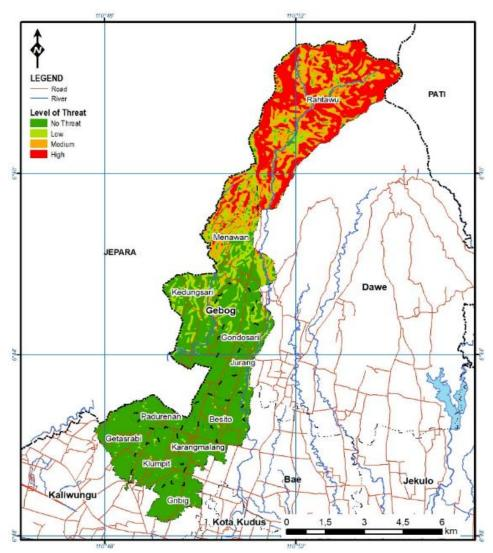


Figure 1: Landslide Threat/Hazard Map in Gebog Sub-District, Kudus Regency

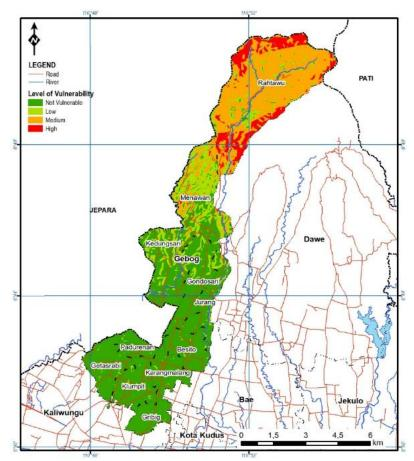


Figure 2: Vulnerability Map to Landslides in Gebog Sub-District, Kudus Regency

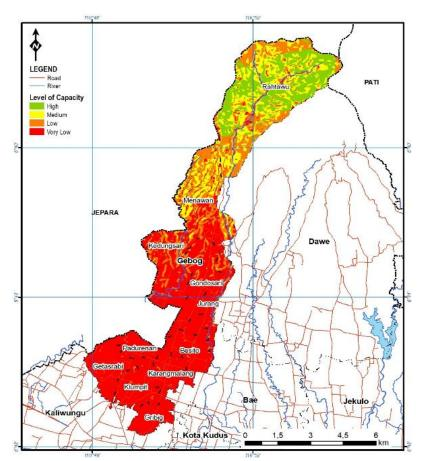


Figure 3: Community Capacity Level Map for Landslide Disaster in Gebog Subdistrict, Kudus Regency

According to table 2, it can be explained that the area of high landslide risk level in Gebog Subdistrict is 1125.99 ha (18.66% of the total administrative area of Gebog Subdistrict). Villages that have a high landslide risk area are Rahtawu village (1055.51 ha) and Menawan village (70.48 ha). The area with a moderate landslide risk level is 897.27 ha (14.87% of the administrative area of Gebog subdistrict).

Table 2	
Risk Level Distribution of Landslide Disaster in Gebog Subdistrict, Kudus Regency	

S.N.	Village Name	No Landslide Risk		Low La Ris		Medium Landslide Risk		Hard Landslide Risk	
D. 1 1 .	v mage rvame	Area (Ha)	Area (%)	Area (Ha)	Area (%)	Area (Ha)	Area (%)	Area (Ha)	Area (%)
1	Besito	304,07	9	5,60	1	0,00	0	0	0,00
2	Getasrabi	412,52	13	9,68	1	0,00	0	0	0,00
3	Gondosari	402,68	12	47,99	6	0,22	0	0	0,00
4	Gribig	242,56	7	0,74	0	0,00	0	0	0,00
5	Jurang	281,88	9	46,78	6	1,55	0	0	0,00
6	Karangmalang	283,42	9	2,85	0	0,00	0	0	0,00
7	Kedungsari	520,96	16	149,05	20	7,17	1	0	0,00
8	Klumpit	344,81	11	5,78	1	0,00	0	0	0,00
9	Menawan	247,68	8	283,60	37	233,65	26	70,48	6,26
10	Padurenan	144,84	4	1,73	0	0,00	0	0	0,00
11	Rahtawu	62,79	2	209,81	27	654,7	73	1055,51	93,74
Т	otal area(Ha)	3248,21		763,61		897,27		1125,99	6035,08
Т	otal area (%)	53,82		12,65		14,87		18,66	100

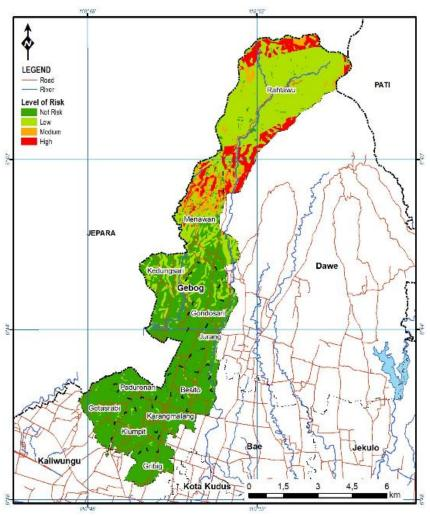


Figure 4: Landslide Disaster Risk Level Map in Gebog Sub-district, Kudus Regency

The area with a low category of landslide risk is 763.61 hectares (12.65% of the administrative area of Gebog Subdistrict) while the area that is not at risk of landslides is 3248.21 Ha (53.82% of the administrative area of Gebog subdistrict). Furthermore, the spatial extent of landslide disaster risk level in 11 villages in Gebog sub-district is presented in figure 4 as Landslide Disaster Risk Level Map in Gebog sub-district, Kudus Regency.

In this study, the existing landslide disaster risk management is evaluated through sub-variables of pre-disaster, duringdisaster and post-disaster management. The evaluation is tailored to the research needs and local conditions using 99 samples. The majority of existing risk management in Gebog sub-district, Kudus Regency, shows low (35.35%) and very low (25.25%) criteria. The data is presented in table 3. The results of the landslide disaster risk management instrument for each indicator are described as follows:

Landslide Disaster Risk Management at the Pre-Disaster Stage: Pre-disaster risk management indicators are examined using a questionnaire divided into four topics: prevention, preparedness, early warning and mitigation. The majority of respondents indicate very low (56.56%) and low (33.33%) criteria. This data is displayed in table 4.

Management of Landslide Disaster Risk at the Emergency Response Stage (Emergency Response and Emergency Assistance for Landslide Disasters): Management during a landslide disaster is also studied using a questionnaire. Most respondents fall under the low criterion (58.58%), indicating that community efforts during a landslide need to be improved. This data is available in table 5.

The average score for risk management during a landslide is moderate (3.26). The community indicators include (a) efforts to evacuate family members or landslide victims to safer places (b) presence of assistance during the evacuation process (c) data collection on the number of casualties and material losses due to the landslide (d) external aid during the landslide (e) community awareness of the required aid during a disaster and (f) community participation in reporting when a landslide occurs.

Table 3
Frequency Data of Respondents and Criteria for Landslide Disaster Risk Management
in Gebog Sub-District, Kudus Regency

S.N.	Value Interval	Criteria	Frequency	Percentage (%)
1	0 - < 6,4	Very low	25	25,25
2	6,4 - < 12,8	Low	35	35,35
3	12,8 - < 19,2	Moderate	21	21,21
4	19,2 - < 25,6	High	12	12,12
5	25,6 - 32	Very high	6	6,06
		Total	99	100,00

Table 4 Frequency Data of Respondents in Terrain Units and Criteria for Pre-Disaster Landslide Risk Management in Gebog Sub-District, Kudus Regency

S.N.	Value Interval	Criteria	Frequency	Percentage (%)
1	0 - < 4,2	Very low	56	56,56
2	4,2 - < 8,4	Low	33	33,33
3	8,4 - <12,6	Moderate	10	10,10
4	12,6 - < 16,8	High	0	0,00
5	16,8 - < 21	Very high	0	0,00
	Total	99	100,00	

Table 5

Frequency of Respondents in Terrain Units and Criteria for Risk Management During Landslide Disasters

S.N.	Value Interval	Criteria	Frequency	Percentage (%)
1	0 - < 1,6	Very low	0	0
2	1,6 - < 3,2	Low	58	58,58
3	3,2 - < 4,8	Moderate	36	36,36
4	4,8 - < 6,4	High	5	5,05
5	6,4 - < 8	Very high	0	0
	Total	99	100,00	

In practice, community involvement during disasters does exist but is still relatively limited.

Risk Management of Landslide Disasters in the Post-Disaster Phase: Post-disaster risk management is examined using a questionnaire. Most of the respondents fall under the low criterion (73.3%). The average score for risk management in the post-disaster phase is moderate (1.24). Community indicators include recovery activities, Government assistance and reconstruction efforts. This data is shown in table 6.

The indicators possessed by the community are: (a) There are recovery activities for landslide disaster victims (b) There is Government assistance for the post-disaster recovery process and (c) There are reconstruction activities for landslide disaster victims.

Strategies for Community-Based Landslide Disaster Risk Reduction Management in Gebog Sub-District, Kudus Regency: The strategy for reducing landslide risk is based on data from interviews, questionnaires and focus group discussions (FGD) conducted by the Regional Disaster Management Agency (BPBD). This strategy extends existing disaster management frameworks from BNPB, BAPPENAS, UNDP, UNISDR and the 2007 Disaster Management Law (Law No. 24 of 2007). The researchers combined relevant components and specifically added actions to reduce landslide risks such as threat reduction, vulnerability reduction and enhancing community capacity to face landslides. Implementers of these activities include the community, Government and private sector. The community's involvement in each activity aims to increase their awareness of being both the subject and object of disasters.

The risk-reduction strategy starts with pre-disaster conditions and includes threat reduction, vulnerability mitigation and capacity building. If a disaster occurs, it transits to emergency response activities like quick response and evacuation. Post-disaster, rehabilitation and reconstruction activities take place. All activities involve the community, the community with the Government and the community with the private sector. Detailed activities conducted by these groups can be seen from table 7 to table 13. The community-based landslide risk reduction strategy is presented in figure 5.

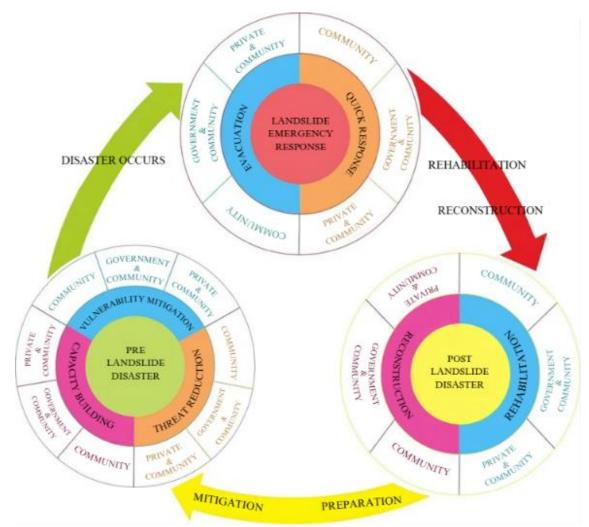


Figure 5: Community-Based Landslide Disaster Risk Reduction (DRR/PPRB) Management Strategy

pondents in Field Units and Kisk Management Criteria in the Fost-Disaster T na											
S.N.	Value Interval	Criteria	Frequency	Percentage (%)							
1	0 - < 0,6	Very low	0	0							
2	0,6 - < 1,2	Low	73	73,3							
3	1,2 - < 1,8	Moderate	21	21,7							
4	1,8 - < 2,4	High	0	0							
5	2,4 - < 3	Very high	5	5,05							
		Total	99	100,00							

Table 6

Frequency of Respondents in Field Units and Risk Management Criteria in the Post-Disaster Phase of Landslide

Table 7

Activities that can be carried out by the community, Government and private sector to reduce threats at the pre-landslide disaster stage

1.Otph2.Arob3.Tolarisco:loalar4.Laisto5.Pla(suand6.Inddis7.Spma8.Imspa9.Imba:an:10.Cron11.Wa12.Di13.Or	Private and Community	aı	Government and Community	Community
ph 2. Ar ob 3. To lar mi co loa lar 4. La is to 5. Pla (su and 6. Ind dis 7. Sp ma 8. Im spa 9. Im ba an 10. Cr on 11. Wa inf wa 12. Di 13. Or	Filvate and Community		Government and Community	Community
ob 3. To lar mi co loa lar 4. La is to 5. Pla (st and 6. Ind dis 7. Sp ma 8. Im spa 9. Im ba and 10. Cr on 11. Wi inf wa 12. Di 13. Or	Observation of landslide henomena.	1.	Constructing embankments to prevent landslides on sloping land.	1. People should inspect cracks in the ground and muddy wate
 3. To lar mi constraints 3. To lar mi constraints 4. La is to 5. Pla (st and dis 7. Sp ma 8. Im spa 9. Im ba. and 10. Cr on 11. Wr inf wa 12. Di 13. Or 	Analysis of the results of landslide bservation.	2.	Strengthening the physical structures in landslide-prone areas.	flow on slopes as initial signs o impending landslide disasters.
is to 5. Pla (su and 6. Ind dis 7. Sp ma 8. Im spa 8. Im ba and 10. Cr on 11. Wi inf wa 12. Di 13. Or	or prevent landslides on sloping and, heavy construction should be ninimized because heavy onstruction increases the soil's bad, making it more prone to andslides.	3. 4. 5.	Managing water channels to prevent water from infiltrating the soil in hilly and landslide-prone areas. Developing landslide hazard maps for villages or regions with landslide potential. Observing cracks or signs of landslide	 To prevent landslides on hilly terrain, it is advised not to create ponds or water bodies in the area, as these can accelerate soil saturation and increase the soil's weight, making it mor- prone to landslides.
(su and dis 7. Sp ma 8. Im spa 9. Im ba an 10. Cr on 11. W inf wa 12. Di 13. Or	s necessary if residential areas are be built.	6.	disasters. Selecting landslide risk reduction	3. Avoid tree-cutting on hill slopes to prevent landslides.
 6. Ind dis 7. Sp ma 8. Im spa 9. Im baa 10. Cr on 11. Waan 11. Waaa 12. Di 13. Or 	Planting sturdy, deep-rooted trees such as mahogany, teak, rosewood nd others) in landslide-prone areas.	7.	measures. Developing landslide risk reduction action plans.	 To prevent landslides on steep land, people are prohibited from cutting into the slope.
 7. Sp ma 8. Im spa 9. Im baa and and and and and and and and and a	ncreasing commitment to landslide isaster mitigation.	8.	Analyzing the results of landslide disaster observations.	5. Strengthening community social resilience (establishing
9. Im ba an 10. Cr on 11. W inf wa 12. Di 13. Or	patial planning and environmental nanagement.	9.	Spatial planning for disaster-prone areas and environmental management.	Disaster Preparedness Groups to deal with landslide disasters
ba: an: 10. Cr on 11. W inf wa 12. Di 13. Or	mplementation and enforcement of patial planning.	1.	Enhancement of regulations for safety	6. Implementation of community led spatial planning for disaster
10. Cr on 11. Wi inf wa 12. Di 13. Or	mplementation of spatial planning ased on landslide disaster risk nalysis.	2.	and comfort in landslide-prone areas. Introduction and assessment of landslide disaster threats.	prone areas. 7. Education and training in landslide disaster management
inf wa 12. Di 13. Or	Creating brochures/leaflets/posters n landslide disasters.	3.	Analysis of potential landslide disaster impacts.	8. Observation of landslid disaster symptoms.
13. Or	Videspread dissemination of nformation about landslide disaster varnings.	4.	Determination of readiness mechanisms and disaster impact mitigation for landslides.	 Identification of the results o landslide disaster symptom observations.
tee	Disaster education and training. Drganization, installation and	5.	Development of landslide disaster mitigation plans coordinated with	10. Dissemination of information on landslide disaster warnings.
14. Pr	esting of early warning systems. Provision and preparation of	6.	(BNPB, BPBD and local governments). Participatory disaster mitigation	 Initiation of early actions by the community.
15. Pro ma	ssential supply items. Provision and preparation of naterials, goods and equipment for nfrastructure recovery.	7. 8. 9.	planning for landslides. Precise identification and recognition of landslide disaster threat sources. Organization, installation and testing of early warning systems for landslides. Control over the management and control of landslide disaster sources.	12. Implementation and supervision of spatial planning based on landslide disaster risk analysis.

Table 8

Activities that can be carried out by the community, Government and private sector to enhance community capacity at the pre-landslide disaster stage

	at the pre-landslide disaster stage								
	Community		Government and Community		Private and Community				
1.	Instilling a culture of disaster	1.	Establishment of landslide disaster	1.	Management of landslide disaster				
	awareness and emergency response		management institutions at the local		education at the individual level.				
	in the community.		level (sub-districts/villages).	2.	Enhancing preparedness among the				
2.	Educating the community about	2.	Implementation of an early warning		community, village officials and				
	human actions that can lead to		system that is easily recognizable		personnel in agencies involved in				
	landslides, such as deforestation,		by the community (e.g., using		landslide disaster management.				
	slope cutting and building		different tones for gongs or sirens)	3.	Enhancing the capacity and abilities				
	settlements in landslide-prone		in landslide disaster management.		of individuals, families and				
	areas.	3.	Enforcement of laws and provision		communities to adapt to landslide-				
3.	Ensuring that the community is		of incentives for environmental		prone areas.				
	aware of the landslide-prone areas		preservation in landslide-prone	4.	Individual-level socialization of				
	in their vicinity through the		areas.	_	landslide disaster mitigation.				
	distribution of maps.	4.	Enhancement of regulatory and	5.	Conducting training simulations for				
4.	Conducting awareness campaigns		institutional capacities for landslide		landslide disaster scenarios.				
	for residents on landslide	-	disaster management.	6.	Enhancing the practice of landslide				
~	mitigation.	5.	Enhancement of community	-	disaster response simulations.				
5.	Providing educational programs on		knowledge about landslide	7.	Providing landslide disaster				
	landslide disasters in landslide-		disasters through local content in		simulation training at the individual				
~	prone areas.	~	the school curriculum.	0	level.				
6.	Offering training sessions to	6.	Vigilant monitoring of the	8.	Improving programs that encourage				
	residents in landslide-prone areas		implementation of landslide		individuals or institutions to				
	(e.g., disaster preparedness		disaster regulations		actively engage in landslide disaster				
7	training, shelter management).	1	Create a Landalida Hayand Man	9.	mitigation actions.				
7.	Strengthening the establishment of	1. 2.	Create a Landslide Hazard Map.	9.	Considering landslide disaster				
	community organizations (e.g.,	۷.	Develop a Disaster Management Program (Training, education,		insurance.				
	youth groups) in the field of landslide disaster management.		•						
0	Self-training and training family		drills and standard operating procedures).						
8.	members on what to do in the event	3.	Allocate a budget for Disaster						
	of a landslide disaster.	5.	Management in the local						
9.	Preparing a disaster preparedness		government's budget (APBD).						
).	bag containing essential supplies	4.	Compile data on the potential roles						
	such as food, drinking water, a		of Community Security (Hansip) or						
	small box with necessary		Public Order Officers (Linmas).						
	medications and more.	5.	Prepare paramedic data and						
			facilitate First Aid (P3K) supplies.						
		6.	Prepare Community Security						
			(Hansip) or Public Order Officers						
			(Linmas) for disaster response.						
		7.	Conduct guidance and outreach						
			programs for Community Security						
			(Hansip), Public Order Officers						
			(Linmas) and the community.						
		8.	Coordinate with the community in						
			preparing disaster response						
			equipment and facilities.						
		9.	Carry out disaster readiness						
			guidance and drills.						
		10.	Identify evacuation locations and						
			alternative routes for evacuations.						
		11.	Establish a Disaster Response						
			Team (TIM) to ensure unified						
		10	command during disaster response.						
		12.	Enhance monitoring through early						
		12	warning efforts.						
		13.	Consider landslide disaster						
			insurance						

Table 9

Activities that can be undertaken by the community, Government and private sector to reduce vulnerability at the

	pre-landslide disaster stage						
	Community		Private and Community		Government and Community		
1.	Communities should create strong building foundations while keeping the upper parts of the buildings lightweight to reduce the risk of landslides.	1.	Training on landslide disaster evacuation and first aid (P3K) for each vulnerable community group.	1. 2.	The use of areas or land with landslide potential should be clearly regulated (restricted) by law. Relocating settlements prone to		
2.	Avoid constructing homes in steeply sloped areas to protect people from landslide disasters.	2.	Mapping or providing visual information on the level of landslide disaster vulnerability in	3.	landslide disasters to safer locations. Establishing observation posts in landslide-prone zones.		
3.	Enhance the diversity of community assets and resources in landslide-prone areas.		a particular region as input to the community and the district government to serve as the basic	4.	Appoint one member of the local leadership or relevant agency personnel (preferably from the Regional Disaster		
4.	Before a disaster occurs, communities should identify and select several locations for potential shelters in case of a disaster.	3.	data for regional development that mitigates disaster risk. Studying the causes and impacts of a disaster to use in disaster		Management Agency or BPBD) as responsible for the team's performance and early warning system activities. The selection of these personnel should		
5.	Discuss with all family members the designated meeting place after a disaster.		mitigation planning and regional development plans.		be known and approved by the local authorities.		
6.	With government support, communities should develop various new public facilities in landslide-prone areas.	4.	Form an early warning team consisting of local government representatives, local	5.	Designate one individual with knowledge of disaster management and trust to take command of evacuation.		
7.	Create a landslide buffer zone or establish a minimum distance (at least 15 meters) between residential buildings		organizations or NGOs, local community leaders and volunteers.		This person is accountable to local authorities and reports any field conditions developments.		
	and the edge of cliffs that have previously experienced landslides or have the potential for landslides.	5.	Allocate responsibilities within the team based on their designated roles and responsibilities in the	6.	Conduct investigations during and after a disaster to determine the causes and methods of mitigation.		
8.	Communities need to form organizations capable of ensuring the safety of vulnerable individuals (the elderly, pregnant women and people with disabilities) in the event of landslides.	6.	early warning system for disaster anticipation. Conduct training for all team members in accordance with their assigned tasks and roles. This	7.	Monitor areas prone to disasters, especially those of economic and service significance, to assess danger levels early and inform users and local residents.		
9.	Train oneself and family members on what to do in the event of a landslide disaster.		training should be led by trained personnel to ensure effective and smooth implementation of	8.	Provide information and awareness to provincial, district, or municipal governments and the general public		
10.	Prepare disaster preparedness kits containing necessary items such as food, drinking water, a small box with essential medications, etc.		activities in the field		regarding landslide disasters and their consequences. This can be achieved through various means, such as distributing posters, booklets and leaflets or directly engaging with communities and government officials.		

Table 10

Activities that can be carried out by the community, Government and private sector for a rapid response during the emergency phase of landslides.

			Characteristics of failusines.		C!		
Private and Community			Government and Community	Community			
1.	Immediately report landslide	1.	Quickly coordinate the provision of	1.	Immediately evacuate the		
	disaster incidents to the nearest		assistance to landslide disaster		landslide area or debris flow to a		
	government authorities or disaster		victims.		more stable area.		
	relief organizations.	2.	Hold coordination/consolidation	2.	If escaping is not possible, curl up		
2.	Deploy volunteers to the landslide		meetings promptly with relevant		tightly and protect your head. This		
	disaster site.		disaster-related agencies.		position provides the best		
3.	Prepare evacuation locations and	3.	Immediately establish evacuation		protection for your body.		
	routes.		base camps.	3.	Evacuate to a safer place promptly		
4.	Establish evacuation base camps	4.	Determine the landslide disaster		to save lives.		
	promptly.		status.	4.	Stay away from landslide-prone		
		5.	Examine injured victims and those		slopes during heavy rain.		
			trapped in landslides without				
			entering the landslide area directly.				

Table 11

Activities that can be carried out by the community, Government and private sector for Evacuation during the emergency response phase of a landslide disaster

Community	Government and Community	Private and Community		
Save yourself and your family.	1. Send a Search and Rescue (SAR)	1. Provide first aid to the victims.		
Save valuable possessions and	team or Rapid Response Team	2. Evacuate the victims and offer them		
documents that can be rescued (land	(RRT) to dispatch disaster	2. Evacuate the victures and offer them motivation.		
certificates, diplomas, valuable	management task forces.	3. Establish a communal kitchen.		
_	2. Provide first aid to victims.	4. Prepare clean water and quality		
papers). Report the landslide disaster	3. Evacuate victims and offer them			
I · · · · · · · · · · · · · · · · · · ·		sanitation, nutrition and disaster medicine services.		
incident to the nearest government	support and motivation.			
authorities or private disaster relief	4. Set up a communal kitchen.	5. Set up a temporary shelter.		
agencies.	5. Prepare temporary shelters for	6. Receive assistance and promptly		
Evacuate to a safe location.	displaced individuals.	distribute it.		
Search and rescue landslide disaster	6. Secure the location or area.			
victims.	7. Provide infrastructure support			
Provide emergency care for injured	(shelter, healthcare services,			
individuals.	clothing and food).			
,	•			
	to victims.			
Assist in guiding search and rescue	9. Receive aid and promptly			
teams to the landslide location.	distribute it.			
Help neighbors who require	10. Report to the Subdistrict			
assistance, particularly children, the	Head/Mayor/Governor.			
elderly and individuals with	11. Report to the Ministry of Home			
disabilities.	Affairs and the National Disaster			
Listen to local radio or television	Management Agency			
broadcasts for the latest updates.				
Be vigilant for the possibility of				
the landslide.				
Avoid landslide-affected areas, as secondary landslides may occur. Assist in guiding search and rescue teams to the landslide location. Help neighbors who require assistance, particularly children, the elderly and individuals with disabilities. Listen to local radio or television broadcasts for the latest updates. Be vigilant for the possibility of flooding or debris flow following	 8. Offer counselling and motivation to victims. 9. Receive aid and promptly distribute it. 10. Report to the Subdistrict Head/Mayor/Governor. 11. Report to the Ministry of Home Affairs and the National Disaster 			

Table 12

Activities that can be undertaken by the community, Government and private sector for Rehabilitation in the post-landslide disaster phase

	in the post-fandshoe disaster phase								
	Private and Community		Government and Community		Community				
1.	Receiving and distributing aid	1.	Inventory of the number of victims report	1.	Environmental				
2.	Counselling for adults, spiritual		the count of victims, the extent of damage		improvement in landslide-				
	support and information management	-	and rehabilitation needs	_	prone areas				
	in the field of education	2.	Place victims in safe temporary shelters	2.	Psychological and social				
3.	Debris clearing	3.	Refer victims to health centers or hospitals		recovery for landslide				
4.	Participation and roles of community	4.	Light rehabilitation or reconstruction of		disaster victims				
	organizations, businesses and the		public facilities	3.	Debris cleanup due to				
	public	5.	Receive and distribute aid		landslide disasters				
5.	Providing assistance for repairing	6.	Report to the sub-district head/mayor/regent						
	community houses	7.	Facilitate the establishment of conditions for						
6.	Supplying basic needs such as water		smooth governance and development						
	and sanitation, food, clothing, shelter,	8.	Swift and accurate assessment of location,						
	health services and counselling.		damage and losses						
		9.	Strengthening the capacity of central and						
			regional governments for coordination						
		10. Revitalization of the functions of village,							
			sub-district, regency and provincial city						
			governments						
		11.	Restoration of public services, government						
			support facilities, capacity building, planning						
			and funding						
		12.	Enhancement of social, economic and						
			cultural conditions.						
L									

Table 13 Activities that can be undertaken by the community, Government and private sector for Reconstruction in the post-landslide disaster phase

Community			Government and Community		Private and Community	
1.	Report damage to public facilities to the relevant authorities.	1.	Rapid assessment of damage and needs.	1.	Help direct search and rescue teams to the landslide location.	
2.	Inspect the foundation, house condition and the surrounding land in the landslide-affected area.	2.	Implementation of proper construction and the use of better and disaster-resistant equipment	2.	Handling of emergency patients (Emergency Medical Services - EMS).	
3.	Replant the area affected by landslides or its vicinity to prevent erosion that has damaged the topsoil layer, which can lead to flooding.		for infrastructure and facility reconstruction. Reconstruction of community social facilities.	3.	Implementation of appropriate construction and the use of better and disaster-resistant equipment for infrastructure and facility	
4.	Seek advice or guidance from individuals knowledgeable about landslides to evaluate the threats and techniques for reducing landslide risks.	4. 5. 6.	Reestablishment of the social and cultural life of the community. Enhancement of public service functions or Improvement of essential services	4. 5.	reconstruction. Reconstruction of community social facilities. Reviving the social and cultural life of the community.	
5.	Repair and reconstruct damaged houses.		within the community.	6.	Enhancement of public service functions.	
6.	Repair public infrastructure and amenities.			7.	Improvement of essential services within the community.	

Discussion

Landslide disaster risk management in the study area has an average of low criteria. The results of data analysis from various questions about landslide disaster risk management consisting of pre-disaster risk management risk management during disasters and post-disaster landslide risk management, there are variations in answers from respondents with an average included in the low criteria.

The results of the study are in accordance with the statement of Lassa Jonathan et al¹⁴ that the reality in the field of community participation in disaster management tends to be low. This means that disaster risk management activities carried out by the community are only a few or only a small part of the many activities that should be carried out.

Paripurno et al¹⁸ stated that in disaster risk management, the community is the first party to directly deal with threats and disasters. Therefore, community readiness and community involvement determine the size of the disaster impact in the community. In community-based disaster risk management, a good community is a community that can organize itself both before a disaster, during a disaster and after a disaster by using the resources they have as much as possible to prevent, reduce, avoid and recover from the impact of disasters.

In line with the results of research on disaster risk management that is still low, Handayani⁸ explained that so far disaster risk management is still considered not a priority and only comes at any time, even though we live in areas vulnerable to disaster threats. Therefore, an understanding of disaster management needs to be understood and mastered by the community, Government and the private sector, so that we can better manage disasters around us together. According to Jones et al¹⁰, a case study in Nepal shows that

Government policies in disaster risk reduction (DRR) have a significant impact on the community. This is because the Government can actively institutionalize disaster risk reduction and tends to pay attention to its management. Community-supported Government involvement is crucial in managing landslide disaster risks minimizing property damage and loss of life. In disaster risk reduction, disaster risk maps play a very important role. Landslide risk maps are thought to play an important role in landslide disasters, landslide mitigation and management²².

The community-based landslide disaster risk reduction strategy covers pre-disaster, during-disaster/emergency response and post-disaster conditions. In the pre-disaster phase, activities include: (1) reducing landslide threats carried out by the Government and community, private sector and community, as well as by the community alone (2) minimizing landslide vulnerability conducted by the government and community, private sector and community and solely by the community and (3) enhancing community capacity to face landslides, led by the Government and community, private sector and community and the community itself.

During disaster conditions, activities that can be carried out by the community, Government and the private sector are rapid response at the emergency response stage and evacuation at the emergency response stage of the landslide disaster. During post-disaster conditions, activities that can be carried out by the community, Government and the private sector are to carry out rehabilitation in the postdisaster stage and reconstruction in the post-disaster landslide stage. If the activities detailed in the strategy are well implemented by the Government, the private sector and the community, disaster risk reduction will be minimized.

Conclusion

According to the research results, it can be concluded that the level of landslide risk in the research area includes (a) high landslide risk, (b) moderate landslide risk, (c) low landslide risk and (d) areas that are not at risk of landslides. The landslide risk level is evenly distributed in the study area. The area with a high landslide risk level in Gebog subdistrict is 1125.99 hectares. The area with a medium landslide risk level is 897.27 hectares. The area with a low level of landslide risk category is 763.61 ha. Meanwhile, the area that is not at risk of landslides is 3248.21 hectares. Villages with high landslide risk areas are Rahtawu village (1055.51 ha) and Menawan village (70.48 ha).

Pre-landslide risk management includes prevention, preparedness, early warning and mitigation activities which are carried out by the community, mostly showing very low (56.56%) and low (33.33%) criteria. The management of landslide disaster risk in the event of a landslide disaster is mostly in the low criteria (58.58%). This shows that the management of landslide disaster risk carried out by the community during a landslide disaster is still low. Disaster risk management by the community in the post-landslide disaster stage is mostly in the low criteria (73.3%). Realities are: (a) There are recovery activities for landslide victims, (b) There is assistance from the Government for the post-disaster recovery process and (c) There are reconstruction activities for landslide victims, but they are still low or in small intensity.

The landslide disaster risk reduction management strategy resulting from the research is a new discovery about disaster risk reduction strategies specific to landslide disasters which is a development of disaster risk management strategies in general. Existing activities need to be carried out jointly by the community, Government and the private sector to reduce disaster losses.

According to the results of the study, it is recommended that: (a) Areas with high landslide risk should get serious attention in order to reduce losses as small as possible in the event of a landslide, (b) Management of landslide disaster risk in the research area must be improved both in predisaster, during disaster and in post-landslide disaster, (c) The landslide disaster risk reduction management strategy is very important to implement. The Government must work together with the community and the private sector to implement landslide disaster risk reduction strategies to minimize losses in the event of a landslide disaster.

Acknowledgement

We would like to express our heartfelt gratitude to LP2M (Institute for Research and Community Service) of Universitas Negeri Semarang. We extend our thanks to Prof. Dr. Suwito Eko Pramono, M.Pd, the Chairman of LP2M, for his support in the form of funding for the Basic Research through the Budget Implementation List (DIPA) of Universitas Negeri Semarang, Number: SP DIPA-

023.17.2.677507/2021. This support was provided in accordance with the Agreement on Research Implementation of DIPA Funds for UNNES in 2021, number 25.26.4/UN37/PPK.3.1, dated April 26, 2021.

References

1. Ahmed Z., Disaster risks and disaster management policies and practices in Pakistan: A critical analysis of Disaster Management Act 2010 of Pakistan, *International Journal of Disaster Risk Reduction*, **4**, 15-20 (**2013**)

2. Andersson-Sköld Y., Bergman R., Johansson M., Persson E. and Nyberg L., Landslide risk management—A brief overview and example from Sweden of current situation and climate change, *International Journal of Disaster Risk Reduction*, **3**, 44-61 (**2013**)

3. BPBD 2018, Data Bencana Tahunan di Kabupaten Kudus, Badan Penanggulangan Bencana Daerah Kabupaten Kudus (**2018**)

4. Fakhruddin S.H.M. and Chivakidakarn Y., A case study for early warning and disaster management in Thailand, *International Journal of Disaster Risk Reduction*, **9**, 159-180 (**2014**)

5. Fan X., Van Westen C.J., Xu Q., Gorum T. and Dai F., Analysis of landslide induced by the 2008 Wenchuan earthquake, *Journal of Asian Earth Sciences*, **57**, 25-37 (**2012**)

6. Ghosh Sajal Kumar and Sar Ashok Kumar, The Sendai Framework for Disaster Risk Reduction and Disaster Management Plan of Indian Railways, School of Management, Kalinga Institute of Industrial Technology Deemed to be University, Bhubaneswar, Odisha, INDIA, *Disaster Advances*, **14**, 79-89 (**2021**)

7. Göransson G., Norrman J., Larson M., Alén C. and Rosén L., A methodology for estimating risks associated with landslides of contaminated soil into rivers, *Journal Science of the Total Environment*, **472**, 481-495 (**2014**)

8. Handayani Riny, Analisis partisipasi masyarakat dan peran pemerintah daerah dalam pelaksanaan manajemen bencana di kabupaten serang provinsi banten, *Proceeding*, Simposium Nasional Otonomi Daerah 2011, Prodi Ilmu Administrasi negara FISIP Universitas Sultan Ageng Tirtayasa, hal 207 -214 (**2011**)

9. Imanda Amy, Penanganan Permukiman Di Kawasan Rawan Bencana Gerakan Tanah (Handling Settlements in Areas Prone to Land Movement Disasters), Studi Kasus: Permukiman Sekitar Ngarai Sianok di Kelurahan Belakang Balok, Kota Bukittinggi (Case Study: Settlements around Ngarai Sianok in Behind Balok Village, Bukittinggi City), *Jurnal perencanaan Wilayah dan Kota*, **24(2)**, 141-156 (**2013**)

10. Jones S., Oven K.J., Manyena B. and Aryal K., Governance struggles and policy processes in disaster risk reduction: A case study from Nepal, *Geoforum*, **57**, 78-9 (**2014**)

11. Kabir Md. Humayain and Mahmud Nahid, Vulnerabilities to landslides in Chittagong Metropolitan Area, Bangladesh, Institute of Forestry and Environmental Sciences, University of Chittagong, Bangladesh, *Disaster Advances*, **14**, 37-47 (**2021**)

12. Karnawati Dwikorita, Geology for Regional Development, Modul Pelatihan Jabatan Fungsional Perencana Madya, Teknik Geologi Universitas Gajah Mada, Yogyakarta (**2005**) 13. Kwong A.K.L., Wang M., Lee C.F. and Law K.T., A review of landslide problems and mitigation measures in Chongqing and Hong Kong: similarities and differences, *Journal Engineering Geology*, **76**(1), 27-39 (**2004**)

14. Lassa J., Pujiono P., Pristiyanto D., Paripurno E.T., Magatani A. and Purwati H., Pengelolaan Risiko Bencana Berbasis Komunitas (Community Based Disaster Risk Management), Jakarta: PT, Gramedia Widiasarana Indonesia (**2009**)

15. Muta'ali L., *Perencanaan pengembangan wilayah berbasis pengurangan risiko bencana*, Badan Penerbit Fakultas Geografi (BPFG), Universitas Gadjah Mada (**2014**)

16. Negi Raghuveer, Sati Sarswati Prakash, Rawat Ashish, Jayal Tripti, Sharma Vikram, Kumar Parvendra and Chauhan Gambhir Singh, Assessment of soil erosion using WSA and SPR techniques for Giri watershed, Himachal Pradesh, NW Himalaya, India, *Disaster Advances*, **16(6)**, 18-44 (**2023**)

17. Paripurno Eko Teguh, Penanggulangan Bencana oleh Komunitas (Disaster Management by Community), Pusat Studi Manajemen Bencana (Center for Disaster Management Studies) UPN Veteran Yogyakarta (**2016**)

18. Paripurno Eko Teguh, Penanggulangan Bencana oleh Masyarakat, Yogyakarta: Pusat Studi Manajemen Bencana UPN Veteran Yogyakarta (**2006**)

19. Peraturan Kepala Badan Nasional Penanggulangan Bencana (Role of the Head of The National Disaster Management Agency) (Perka BNPB) Nomor 2 Tahun 2012 tentang Pedoman Umum Pengkajian Risiko Bencana, Badan Nasional Penanggulangan Bencana (Regarding the General Guidelines for Disaster Risk assessment) Jakarta (2012)

20. Peraturan Menteri Pekerjaan Umum (Regulation of the Minister of Public Works) No. 22/PRT/M/2007, Pedoman Penataan Ruang Kawasan Rawan Bencana Longsor (Guidelines for Spatial Planning in Landslide Prone Areas) Departemen Pekerjaan Umum (public Works Department) (**2007**)

21. Saaty T.L., Pengambilan keputusan bagi para pemimpin (Decision making for Leaders), PT Pustaka Binaman Pressindo, Jakarta, Terjemahan dari Decision Making for Leaders the Analytical Hierarchy Process for Decision in Complex World (1993)

22. Sarkar Kallol and Mandal Sujit, Assessment of Landslide risk using BLR and AHP for South Sikkim Himalaya, India, Department of Geography, University of Gour Banga, *Disaster Advances*, **14**, 1-25 (**2021**)

23. Undang-undang Republik Indonesia (Regulation of the Republic Indonesia) UURI Nomor 24 tahun 2007 tentang Penanggulangan Bencana (About Disaster management) (**2007**)

24. Yilmaz I., Landslide susceptibility mapping using frequency ratio, logistic regression, artificial neural networks and their comparison: a case study from Kat landslides (Tokat—Turkey), *Journal Geosciences*, **35(6)**, 1125-1138 (**2009**).

(Received 17th November 2023, accepted 11th January 2024)